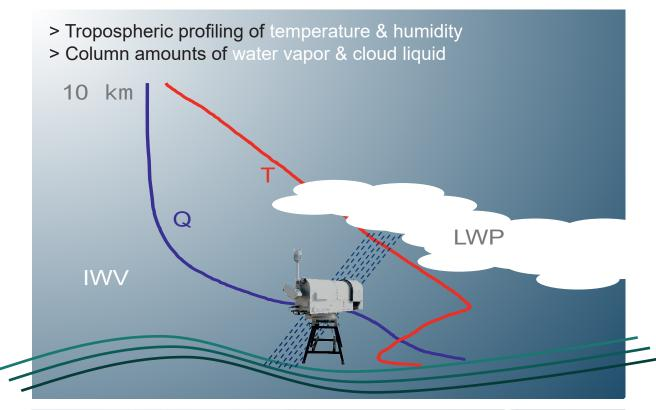
Humidity & Temperature Profilers

Microwave Radiometers HATPRO / LHATPRO

RPG-HATPRO G5 Series

> high-precision microwave radiometers







GROUND-BASED

Complement the satellite view

MICROWAVE

Works in clouds & moderate rain

RADIOMETERS

Passive / radiosilent operation



14-channel radiometer RPG-HATPRO-G5

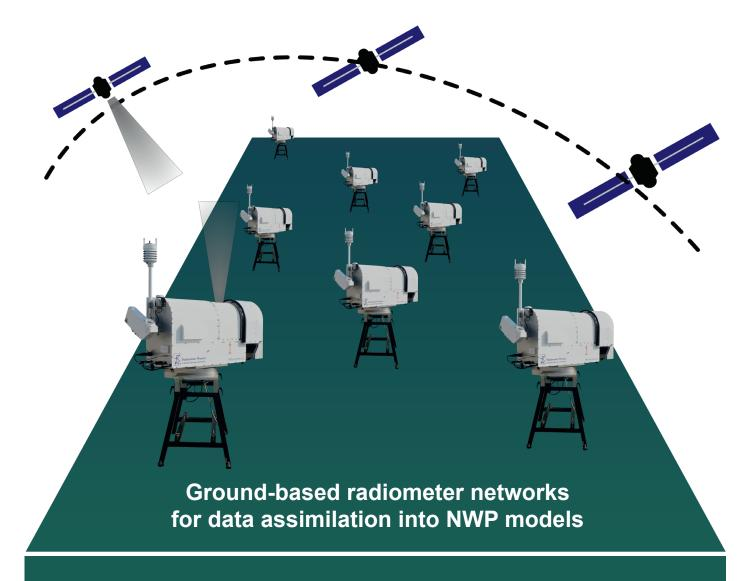
- > Synchronous data acquisition of all receiver channels:

 Capture the complete troposhere above the radiometer @ 1s resolution
- > Real-time data stream via network interface

Atmospheric data products

- > Derived from accurately calibrated brightness temperatures (> page 6)
- > Based on state-of-the-art retrieval algorithms optimized for the deployment site





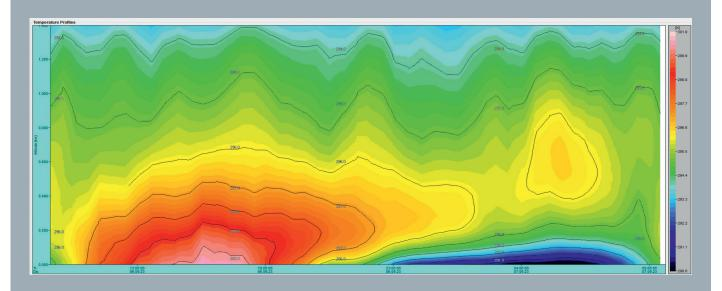
- > Designed for operational use
- > Since 2003: More than 300 deployments in all climate zones
- > Automatic elevation scanning mode: Enhanced temperature profiling in the boundary layer





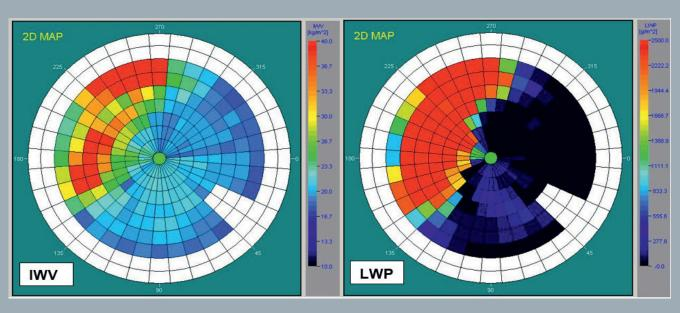
Included: Software package for operation & control

- > User-definable observation strategies
- > Automatic storage into standard data formats
- > Real-time displays of all observations



Evolution of temperature profile in the lowest kilometer

Automatic full-sky scanning with optional turn table





Features of RPG-HATPRO / LHATPRO



Integrated GPS & automatic weather station

Water repellent observation window

IR radiometer for cloud base height

Powerful blower/heater system for mitigation of rain, fog & dew

Net capability via Ethernet interface

Azimuth turn table for full sky scanning & tracking

Solid stand



RPG-HATPRO: Generation 5 makes the difference



State-of-the-art microwave receiver technology

Direct detection filter-bank design Immune to RFI < 18 GHz

Parallel acquisition 100% duty cycle

High temporal resolution: all channels in 1 second

Noise-adding receivers

Low noise + high stability

High-precision absolute calibration with blackbody targets



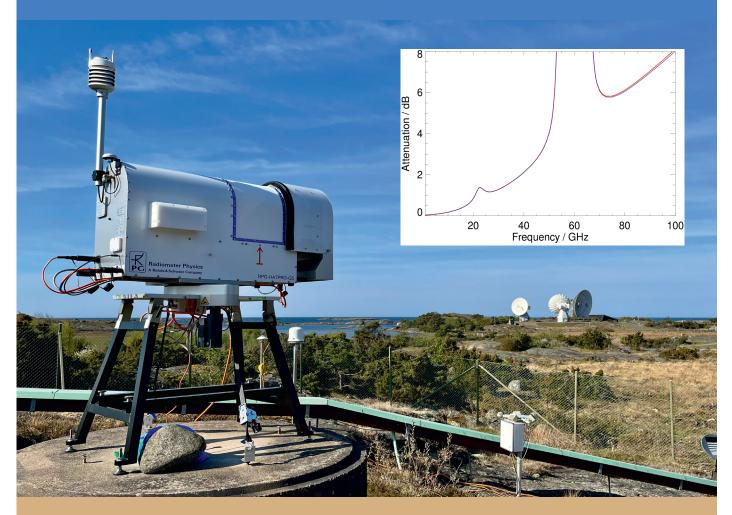
Accurate radiometric observations boost the quality of atmospheric products





Spacecraft / Satellite Tracking with RPG-HATPRO-G5

- > Sychronous line-of-sight observations of attenuation spectra (1-100 GHz) and tropospheric wet delay @ 1 s resolution
- > Real-time data stream via network interface
- > Accurate full sky scanning (< 0.1° resolution)



Why multi-channel?

- > Attenuation & delay for radio wave propagation derived from the troposphere's thermal emission spectrum
- > 14 selected channels fully characterize this emission spectrum between 1 and 100 GHz



RPG-LHATPRO-G5 > Low-Humidity and Temperature Profiler

- > Designed for arctic conditions and high altitudes
- > 7 K-band channels (standard HATPRO) are replaced by 6 channels along the strong water vapor line at 183 GHz

Detailed technical specifications are available upon request.

Please contact us via: remotesensing-sales@radiometer-physics.de



